Hardin County KY-251 Spot Subgrade Stabilization

Partnering acec-ky-thwa-kytr

Jackson Daugherty, PE, PMP Dusty Barrett, PE, PMP American Engineers, Inc.

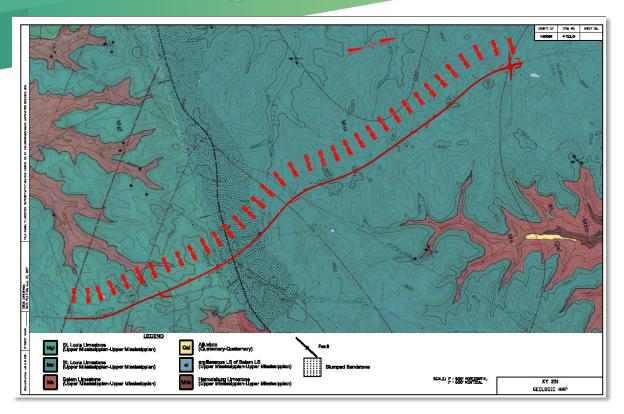


Project Highlights

Karst, faulting and slumped sandstone
 Slope stability
 Subgrade stabilization



Project Setting



Karst

Caves
Sinkholes
Karst ponds
Slumped sandstone



Fault

- Slumped sandstone
- Deep overburden
- Fractured rock
- Seismic potential

These rocks drop down relative to rocks across the fault

AFault scarp

Hanging

wall

Footwall

Extension

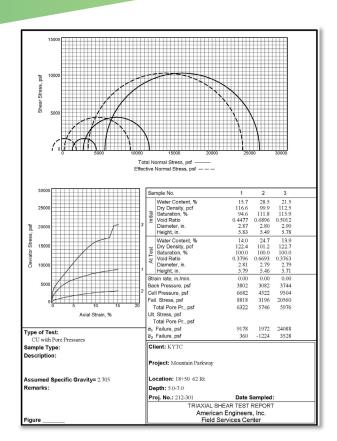
Iluvial far

Typical soil strength parameters
NAVFAC 7.02

Long-term (effective)

Intermediate-term (effective)

Short-term (undrained)









artnerin

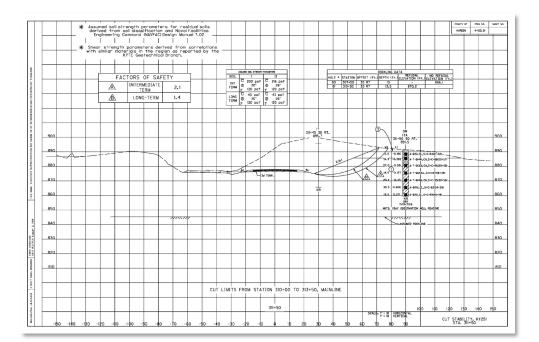
Acec-ky"

Triaxial Test

- Shear and saturation
- Pore pressure dissipation
 - Predisposed failure plane (chert nodules)
 - Lake Barkley

Future projects

- Reduce slopes
- Limit shear strength parameters



ChemicalStoneGeogrid





Cement

Lime

https://www.youtube.com/watch?v=V5B5dv 9B3KE



Selecting the appropriate method

Fines content

Silts and sands vs. clays





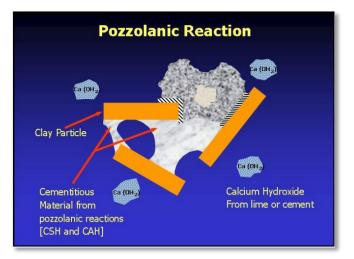
(a) clay particles before adding lime



(b) clay particles after adding lime

Lime

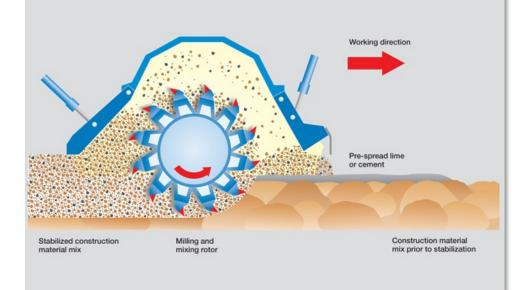
- Calcium cation exchange
- Flocculation-agglomeration
- Pozzolanic reaction
- pH ≥ 12.4



Cement

- Soil-cement
- Cement modified soil

Hydration



Special Note

- Selection during bidding
- Multiple stabilization options
- Station limits indicated in report



Questions

Thanks for participating!

Jackson Daugherty, PE, PMP jdaugherty@aei.cc



Dusty Barrett, PE, PMP dbarrett@aei.cc

Follow us on

